

## MGS 2011-2012 BOARD OF DIRECTORS

<u> </u>				
Officers				
President	Stanley King	Independent	rox52doc @aol.com	(601) 842-3539
1st Vice President	Jim Files	Geodigital Consulting	jfgd @comcast	(601) 853-0701
2nd Vice President	Neil Barnes	Tellus Operating	nbarnes @tellusoperating.com	(601) 898-7444
Secretary	Matt Caton	Tellus Operating	mcaton @tellusoperating.com	(601) 898-7444
Treasurer	Bill Bagnall	Bureau of Land Management	william_bagnall @blm.gov	(601)-977-5417
Webmaster	Steve Walkinshaw	Vision Exploration	steve @visionexploration.com	(601) 607-3227
Advertising	Matt Caton	Tellus Operating	mcaton @tellusoperating.com	(601) 898-7444
Editor	Joe Johnson	Tellus Operating	mgs @treetop.us.com	(601) 898-7444
Boland Scholarship				
President	Jim Files	Geodigital Consulting		(601) 853-0701
Secretary	Dave Cate	Pruet Oil		(601) 948-5279
Members	Ray Lewand Tony Stuart James Starnes Bob Schneeflock	Venture Oil & Gas DEQ Geodigital Consulting		(601) 428-7725 (601) 853-0701
Honorary Membership				
Chairman	Charles H. Williams, Jr.	Vaughey & Vaughey		(601) 982-1212
Members	Dudley J. Hughes E. Ralph Hines Jerry Zoble	Hughes South Corp. Moon-Hines Independent		(601) 420-9892 (601) 572-8300
MGS Representatives				
AAPG	Maurice Birdwell	Independent		(601) 936-6939
GCAGS	Danny Harrelson	U.S. Army Engineers R&D Center		(601) 634-2685
Other				
Environmental Section	Van Dualectuhl	Environmental Met Serv		(601) 002 9222

Environmental Mgt. Serv.

Independent

(601) 992-8233

(601) 842-3539

**Environmental Section** 

Historian

Ken Ruckstuhl

Stanley King

## PRESIDENT'S LETTER Stanley King



How can it be that here it is already May? It seems like about two weeks ago it was Christmas!! If it really is true that time goes faster as you get older then I must be getting older really fast—for this year has flown by.

If it's May then it must be time for our annual Spring Fling. This year it will be held on Thursday, May 10, 2012, at the Jackson Yacht Club, our venue as in recent years past. We'll probably get started socializing about the usual time—as in whenever you get there, with the meal to be served around 6 PM. Make your plans to be there to mingle with fellow geologists and catch up on all the latest. (and if you leave hungry blame only yourself)

This year, as in every year, we have members who have passed away. That is unfortunately a natural occurrence. But I do not remember a year when we've lost so many in such a short time. Since this 2011-2012 year began, the following members have passed on:

Fleming Browning, 11-1-11; Hindman 'Dick' Doxey, 1-16-12;

Jim Furrh\*, 8-27-11; Dee Layman\*, 10-31-11; and Stewart Welch \*, 3-12-12. It seems only fitting to here recognize their passing and to take time and remember them, for I'm sure there are many stories about each we could enjoy. (\* Honorary Lifetime Member)

In mid-April I traveled to Austin for the Mid-Year meeting of the GCAGS Board of Directors. Without going into a long dissertation here, suffice it to say that, in spite of the financial losses of the cancelled 2011 Vera Cruz convention, the Association is still in good financial shape. Additionally, there continues a great impetus to get students involved via the AAPG Student Chapters, the Imperial Barrel Award competition, and Young Professionals of AAPG. In other matters, the question of the potential membership of the Cuban Geological Society was put on hold for the time being. All else seems to be running smoothly within the Association.

The Austin Geological Society will be hosting the 2012 GCAGS convention this fall and it is shaping up to be quite an affair. An extra day was added to the program to include papers from the 2011 cancelled convention. American Airlines has a special discount rate to get you there, as well. Look for announcements via email and, for those of you horse and buggy types, via snail mail.

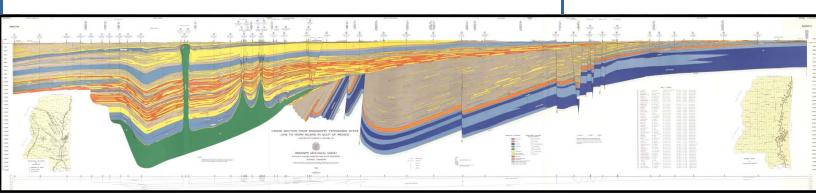
Finally, something that should have begun this letter—a huge 'Thank you" to the officers and committee chairs, including and especially our editor, Joe Johnson, with whom I have had the privilege of working these last few months. Each of you has made my job as president more fulfilling, easier, and just plain fun because of your dedication to our Society and our profession. Say it any way you want, "merci", "gracias", "ευχαριστεω", or whatever, but words fall short of describing the thanks for a job much more than well done. As my term ends at the end of this month and Jim Files ably takes over the reins as President, please give him your full support by volunteering to chair a committee or get involved in some way in YOUR Soci-

Thank you again for the privilege of serving as your President (for this my 4<sup>th</sup> and final time),

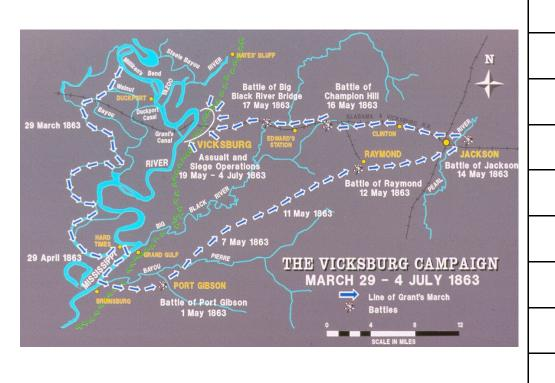
Stanley King

#### SIGNIFICANT OIL AND GAS POOLS AND FORMATIONS OF MISSISSIPPI

2	(Data current to 01/01/92) SIGNIFICANT PRODUCING																		
ERATHEN	SYSTEM		SERIES		GR	OUP	SIGNIFICANT PRODUCING AND NONPRODUCING FORMATIONS (Number of Fields)	PRODUCING ZONES OR POOLS	RESERVOIR	TYPE									
	RNARY	Н	olocene	_															
	QUATERNARY	Pleistocene Pliocene					nonproductive to date												
		м	iocene	2				Frio Gas		White Castle									
٥		0	ligocene	Upper			Frio (15)	Frio Cas Frio "C"		Independence									
CENOZOI	L		ngocene	Lower	Vicks	burg		nonproductive to date											
3	TERTIARY			Upper	Jacks	son		nonproductive to date											
	31						Cockfield (2)	Cockfield		Bruinsburg									
ı		E	ocene	Middle	Claib	orne	Sparto (26)	Sparta		Stanton									
				Ower			Zipha (1)	Zipho Wilcox		Kings Cranfield									
i		P	aleocene	ŝ	Wilco		Wilcox (362) Clayton (1)	numerous localized reservoir names		Camp Shelby									
	_			_	Midw		Selma Chalk (18)	Clayton Selma Chalk Gas Rock Woodruff		Jackson Cary Tinsley									
					Selm	10	Selmo Chalk (18)	Woodruff Eutaw											
								Eutow (41)		Brumfield Christmos City Bank Cholor Hiwanes Kirby Masonite McGraw Morrison Perry Powell Stanley Stevens		linaley Tinaley SoSo Shoron Gwinville Chaparral Avero Heidelberg Tinaley Shoron Tinaley							
		ě					Eagle Ford (2)	Wilburn Eagleford		Pickens Boxterville									
		Opper	Gulfion				Upper Tuscaloosa (15) Middle Tuscaloosa Marine Shale	Upper Tuscaloosa		Gwinville									
							Marine Shale	nonproductive to date Lower Tuscoloosa		Cranfield									
	CRETACEOUS								Tusci	ploosa	Lower Tuscaloosa (156)	Stringer Sands  "A" Sand "B" Sand Arrington Case Denkman Dykes Main McComb Pilot Rollins Smith		Liberty Liberty Froekhaven Brookhaven Brookhaven Little Creek Smithdale Modloileu McComb Brookhaven Little Creek Brookhaven					
		+		-			Dantzler (5)	Massive Dantzler		Brookhoven  W. Pistol Ridge									
					Washit	ta – ricksburg		Washita- Fredericksburg		Thompson's Crk.									
010				Frederi	icksburg	Washita — Fredericksburg (42)	Cuevas Merit-Kennedy		Ansley Puckett										
MESO2	MESOZOIC						Paluxy (56)	Paluxy Dorward Gammill McAlpin		Bolton Bolton Pistol Ridge Waveland									
			Comanche			Mooringsport (34)	Mooringsport		Valley Park										
						Ferry Lake Anhydrite (1)	Ferry Lake Anhydrite Rodessa		Merit Martinville										
	Lower	Lower				Lower	Lower	Lower	Innity	Trinity	Glen Rose Sub- group	Rodessa (78)	Cox Harrington Peacock Rodessa "A" Rodessa "B" Ware		Merit Verba Merit West Raymond West Raymond Oak Grove				
							James (4) Pine Island (7)	James Ls Pine Island		W. Cakvale Pool Creek									
				-				Stigo		Belton									
							Siigo (50)	Boiley Barnes Jennings Sullivan		SoSa W. Gakvale Martinville Martinville									
		Coohullan					Hosston (B1)	Hosston Bootin Bootin Diffrient Pleming Forbes Happer Harrington Hotton Ny Josephine Keily Lavon Stacklar Stacklar		Diamond  Diasylletid Holiday Creek Cistercian W. Sandy Hook Cistercian Holiday Creek Newsom Black Creek Magee Serning Grange									
					Cotto	n Valley	Cotton Valley (43)	Catton Valley Bay Springs Sand		SeSe Bay Springs									
							Haynesville (4)	Haynesville "A" Lime Buckner		Boykin Church Morton									
																Buckner (11)	(Hardin Lime)	辜	
	JURASSIC	U	Upper		Loua	rk	Smockover (78)	Smackover A,B,&C Upper Smackover Lower Smackover Smackover Lime Smackover Sand		E. Tallahala Crk. Lake Utopia Lake Utopia Loring Johns									
							Norphiet (14)	(Denkman)		Pelahatchie									
	TF	L	SIC				Louann Salt Eagle Mills	nonproductive to date											
Г			AN (Absent)	_				Noson		Corinne									
ı	PE	NNS	SYLVANIAN	_			Pottsville (5)	Nevins Buskirk		McKinley Creek Corinne									
l								Gilmer Walker		Corinne Monle Bronch									
	IPPIAN						Parkwood - Pennington (69)	Millerella Carter		Greenwood Springs Amory									
PALEOZOIC	MISSISSIPPI	C	hesterion					Sanders Abernathy		Thorn									
PALEC	ž						Pride Mountain (45)	Rea Evans		Matubby Creek Coleville									
ı	Ut	vor	HAN	_	Harri	Irran	Pride Mountain (45)	Devenien Porceity		McKinley Creek McKinley Creek									
ı		LUR			Niag			nonproductive to date		Maben									
	01	RDO'	VICIAN		Ston	es River	Stones River Dalastone (2)	"Knox-Ordovician" (Snow Zone)	菱	New Hope									
	c	MBI	RIAN		Knox			nonproductive to date											
t	P	REC	AMBRIAN BAS	ENS	NT .														
L	-																		



MGS MEETING SCHEDULE				
When	What/Who	Where		
September 8, 2011	Fall BBQ	Jackson Yacht Club-5:30pm		
October 13, 2011	Gas Hydrate: A Huge Emerging Energy Resource Art Johnson: Hydrate Energy International	River Hills – 11:30am		
November 9, 2011	The Jurassic Norphlet Formation of the Deep Water Eastern Gulf of Mexico: A Revisit of the Sedimentology of Aeolian Systems & Comparisons to both the Modern Namib Desert and Ancient Cedar Mesa Analogues: John B. Wagner*	River Hills – 11:30am		
December, 2011	Christmas Party and Dance	Colonial Country Club		
January 12, 2012	Oil and Gas Finders Unite! New exploitation techniques in resource plays benefit geologists, engineers, and geophysicists alike	River Hills – 11:30am		
February 9, 2012	Geology and the Vicksburg Campaign of the American Civil War	River Hills – 11:30am		
March 8, 2012	Sub-aerial Basins Below Sea Level Provide Unexpected Reservoirs	River Hills – 11:30am		
April 12, 2012	Boland Scholarship Awards	River Hills – 11:30am		
May 10, 2012	Spring Fling	Jackson Yacht Club- 5:30pm		



## **OFFICERS MEETINGS**

August 4, 2011

September 1, 2011

October 6, 2011

November 3, 2011

December 1, 2011

January 5, 2012

February 2, 2012

March 1, 2012

April 5, 2012

May 3, 2012

## MGS LUNCHEON SPEAKER:

Spring Fling May 10th 2012 at the Jackson Yacht Club 5:30pm-8:30 pm.

#### 2011- 2012 BOLAND SCHOLARSHIP RECIPIENTS

The Mississippi Geological Society awarded its annual L. F. Boland Scholarship to four geoscience students at the April 12 meeting. This foursome makes a total of 117 to be honored by the Society for outstanding achievements in the geoscience field since the awards began in 1982-1983. Each student received \$1,000 and a framed certificate denoting her/his achievement.

Laura Sorey – Millsaps College. Laura is from Jackson, Mississippi and is a senior at Millsaps College with a GPA of 3.85. Laura will graduate in May, 2012 and has been accepted at Louisiana State University this coming fall where she will pursue her M. S. degree with a career interest in the petroleum industry. Laura has achieved the President's List at Millsaps, the Wendell B. Johnson Geology Award, the Millsaps Ford Fellowship, and has been a National Merit Finalist. She has been a USGS intern at the Mississippi Water Science Center researching water/land usage in the Yazoo River Basin. She currently tutors in the Millsaps Geology Department. Laura is member of the GSA, a student officer for the Association of Environmental and Exploration Geologists and the student VP for the SEG.

Cary Lindsey – Mississippi State University. Cary is from Plantersville, Mississippi and is a junior at Mississippi State University with a GPA of 3.85. She has previously obtained an Associate of Arts Degree from Itawamba Community College. Cary will graduate in May, 2013 after which she intends to pursue her M. S. degree with a career interest in the geothermal field. She has been a Shackouls Honor College recipient, a NASA Community College Scholar and a member of the All Mississippi Academic Team. She is doing an undergraduate research assessing the geothermal energy potential in the Black Warrior Basin. She has interned for the Southeast Energy Efficiency Alliance in Atlanta, Georgia involving research energy efficiency programs in Mississippi. This summer, she has been accepted for studies by the National Geothermal Academy at the University of Nevada Reno.

**Amber Butler – University of Southern Mississippi.** Amber is from Ellisville, Mississippi and is a junior at USM with a GPA of 3.60. She is a Junior and will graduate in May, 2013 then pursue her M.S. degree with an interest in Paleontology and teaching on the college level. She has achieved the Dean's List at USM, the McCarty Scholarship, the Fidelia Scholarship, a Wal-Mart Scholarship and a NASA Scholarship.

She is a research assistant to the USM faculty on a project funded by the National Science Foundation on floodplain sedimentation along the Lower Mississippi River. She assists in the Physical Geology classes and also volunteers at Petal Upper Elementary School. Amber is the current President of the Southern Geological Society.

**David Austen Cain** – **University of Mississippi.** Austen is from Ringgold, Georgia and is a senior at Ole Miss with a GPA of 3.75. He will graduate in May, 2012 with a B. S. in Geological Engineering and then pursue his M. S. degree with an interest in the petroleum exploration field. He has achieved the Dean's List, received the Brevard Engineering Scholarship, the Adler Engineering Scholarship, the National Assoc. of Geosciences Teachers Scholarship and the Geological Engineering Outstanding Student Award. He is a research assistant with the MMRI doing research concerning saline brines in MS, AL, and LA. Austen is a member of the BETA Club, Future Business Leaders of America, Engineers Without Borders, the Senior Class Council and he captains the Ole Miss Club Soccer Team.

## **Congratulations!**

## Gas-rich states lose fracking lottery

By Joan Gralla

May 14 (Reuters)

While Pennsylvania, northwestern Louisiana and gas-rich areas around the Gulf of Mexico are losing jobs and revenue as the fracking industry shrinks after a price collapse, oil-rich North Dakota and Texas are in the midst of a boom.

Other winners in the fracking lottery include central and southern Louisiana, Mississippi, Ohio and Wyoming, where the economy is expanding and revenues are climbing.

As oil prices are expected to stay around \$100 a barrel for at least a couple of years, the success of these states may last longer. But the high volatility of energy prices may give local economies a headache.

With natural gas prices touching 10-year lows three weeks ago, there could be more pain ahead for gas-rich communities and states where fracking was until recently a growth industry.

The forerunners in fracking natural gas are a case in point.

Parts of northwestern Louisiana, where the Haynesville shale is located, already have been hit as gas rigs left. In Bossier City-Parish, one of the communities in the Haynesville area, the rural district tax revenue fell 25 percent to \$2.5 million from January to April, according to tax administrator Ken Kirspel.

Economists warn that this type of reduction in local revenues could spread throughout Lousiana as natural gas output falls, cutting more jobs and revenue.

In the last two years, the oil and gas extraction industry added 36,000 jobs around the nation. Most of those jobs were in natural gas fracking, according to Dean Baker, an economist with the Center for Economic and Policy Research, in Washington, D.C.

Those jobs could move elsewhere, other experts said.

Fracking is a drilling technique that extracts oil and gas from shale by blasting it with water, sand and chemicals. Environmentalists have raised concerns about possible air and water pollution. Due to these concerns, Vermont is set to ban fracking, and New York has placed a moratorium on it.

How many jobs will be lost in gas production and gained in oil drilling is difficult to estimate, economists say, but local communities in gasrich areas will feel the pain.

The estimated number of jobs lost could reach 72,000 - or double the jobs added during the fracking boom, said Baker of the Center for Economic and Policy Research. This assumes that each fracking job created one more job in related areas, such as trucking and steel manufacturing, and in other sectors, from hotels to shops, where oil and gas workers spend their wages.

GOODBYE GAS, HELLO OIL

The decline in gas rigs happened swiftly in Louisiana's gas-rich Haynesville shale. The number of rigs has dropped to about 40 from over 140 over the past 18 months, said Don Briggs, president of the Louisiana Oil and Gas Association.

"These rigs are moving to Texas or other places to drill wells ... for oil instead of natural gas," he said.

Caddo Parish, which enjoyed the fracking boom, is getting squeezed now. Sales tax revenue fell 18 percent in 2011, and has kept slipping this year, said Erica Bryant, director of finance. "We will have to monitor the situation to determine its effect on our operations."

Some of the economic damage comes from the lost payments that landowners hoped to get from drilling companies.

Suzanne Stinson, the court administrator for Bossier Parish, said a company that leased property from her family for three years has not renewed the contract.

Source: <a href="http://mobile.reuters.com/article/">http://mobile.reuters.com/article/</a>

It didn't come as a surprise to us," she said, noting other landowners had the same experience.

The metropolitan area around Shreveport, a Haynesville drilling hub, had 6,800 mining and logging workers in March 2012, down from a year-ago peak of 7,200, according to the Louisiana Workforce Commission.

The state's severance tax, its natural resource levy, has yet to recover from the Great Recession. It only produced \$764 million in 2011 versus a 2008 peak of \$1.047 billion. The state's budget last year was about \$25 billion.

Natural gas drilling could remain depressed for a couple of years, economists say, because that is how long it could take to work off the oversupply created by fracking.

The price of natural gas has fallen to about \$2.50 per million British thermal units from around \$13.70 in July 2008. Output fell in February, and the decline was the bigger of two monthly drops in 12 months.

Drillers have reacted. The number of gas rigs fell last week to 598, the lowest in a decade. Yet the total number of oil rigs rose to 1,372, a 25-year high..

Pennsylvania, which opened its doors to fracking, has started to see gas rigs leave the state. The number last week fell to 95 from 108 a year ago.

"I think Pennsylvania will see some moderation and there probably will be some short-term adverse effects on jobs," said Eric Smith, a professor at the Tulane Energy Institute, in New Orleans.

The state, whose oil and gas revenue leaped to \$419 million in 2011 from \$176 million in 2006, could see that windfall shrink as more rigs leave, economists said To put that figure in perspective, the state's budget last year totaled \$27 billion, with gambling alone producing \$1.4 billion in 2011 tax revenues.

#### NORTH DAKOTA'S OIL RUSH

Many rigs have moved to North Dakota because of its oil-rich Bakken shale formation.

Its mining and logging sector rose to 21,000 workers in March 2012 from 15,500 in December 2007, and its oil output topped California's in January. Economists expect more gains.

North Dakota's oil production in January averaged 546,284 barrels a day and "I think it's very realistic to assume this becomes a million barrels-a-day production," said John Harju, associate director for research at the University of North Dakota's Energy & Environmental Research Center in Grand Forks.

The state's 3 percent jobless rate could fall further, and might even be lower in a few drilling hotbeds, like Williston.

"There's no unemployment here, everybody's home values have gone up, but at the same time, there is a lot more traffic," said Tom Rolfstad, the town's economic development director.

North Dakota's oil tax revenue - which totaled \$1.027 billion from July 1, 2011 to March 3, 2012 - is expected to keep rising. Its budget is about \$4.2 billion.

The state is aiding its booming localities, planning to send them about \$1.2 billion by the time its two-year budget ends on June 30.

"They certainly have been our Big Brother through this whole thing ... but it is kind of hard to keep up," Rolfstad said.

Source: http://mobile.reuters.com/article/

## FROM THE EDITOR:

This will be the last bulletin for my term as your society editor. It has been my privilege to serve in this position and others for the past 6 years. This society can not function without leaders and membership involvement. Please attend luncheons and meetings as much as possible. Without membership participation relevancy is lost.

Thanks, Joe Johnson

## **Future Meetings of Selected Earth Science Organizations**

EVENT	2011	2012	2013	2014	2015
AAPG Annual Convention & Exhibition (ACE)	10-13 April Houston, TX	22–25 April Long Beach, CA	19–22 May Pittsburgh, PA	6–9 April Houston, TX	31 May-3 June Denver, CO
AAPG International Conference & Exhibition (ICE)	23–26 October Milan, Italy	September Singapore	8–11 September Cartagena, Colombia		Chieffs.
APG Prospect & Property Expo-London (APPEX)	1–3 March London, UK	6–8 March London, UK			
APG Annual Leadership Conference	12–14 August Boulder, CO			医海洋乳粉	
APG Foundation Trustee Associates	7–11 September Lake Tahoe, CA	28 Oct-1 Nov Scottsdale, AZ			
AAPG European Region Conference					
APG Eastern Section	25–27 September Washington, D.C.	22–26 September Cleveland, OH			
APG Gulf Coast Section (GCAGS)	16–19 October Veracruz, Mexico	21–23 October Austin, TX	Sept-Oct TBD New Orleans, LA	Sept-Oct TBD Lafayette, LA	Sept-Oct TBD Houston, TX
APG Mid-Continent Section	1–4 October Oklahoma City, OK				
APG Pacific Section	9–11 May Anchorage, AK	22–25 April Long Beach, CA			
APG Rocky Mountain Section (RMS)	26–29 June Cheyenne, WY	9–12 September Grand Junction, CO	TBD Salt Lake City, UT	TBD Denver, CO	
APG Southwest Section	5–7 June Ruidoso, NM	19–22 May Ft. Worth, TX			
APG Polar Petroleum Potential (3P)	30 Aug–2 Sept Halifax, Nova Scotia				
merican Association of Petroleum Landmen (AAPL) nnual Meeting	8–11 June Boston, MA				
rctic Technology Conference (OTC) New!	7–9 February Houston, TX	3–5 December Houston, TX			-71
sia Pacific Oil & Gas Conference (SPE)	20–22 September Jakarta, Indonesia	22–24 October Perth, Australia			
ssociation of Environmental & Engineering Geologists (AEG)	19–24 September Anchorage, AK	TBD Salt Lake City, UT	TBD Seattle, WA		
anadian Society of Petroleum Geologists (CSPG), anadian Society of Exploration Geoscientists (CSEG), & anadian Well Logging Society (CWLS)	9–13 May Calgary, AB, Canada				
European Assoc. of Geoscientists and Engineers (EAGE)	23–26 May Vienna, Austria	4–7 June Copenhagen, Denmark	9–14 June London, UK		
SEO India — South Asian Geosciences Conference & Exhibition	12–14 January New Delhi, India	Not Held			
SEO Middle East Geosciences Conference and Exhibition	Not Held	4–7 March Bahrain	Not Held		
Geological Assoc. of Canada/ Mineralogical Assoc. of Canada Annual Meeting	25–27 May Ottawa, ON, Canada	27–29 May St. John's, NL, Canada	22–24 May Winnipeg, MB, Canada		
Geological Society of America (GSA)	9–12 October Minneapolis, MN	4–7 November Charlotte, NC	27–30 October Denver, CO		
PTC – International Petroleum Technology Conference AAPG/EAGE/SEG/SPE)	15–17 November Bangkok, Thailand	5–7 December Beijing, China	2–4 December Doha, Qatar	TBD Kuala Lumpur, Malaysia	
National Association of Black Geologists & Geophysicist NABGG)	7–10 September San Francisco, CA				
NAPE – North American Prospect Expo (AAPL) – Winter	16–18 February Houston, TX	22-24 February Houston, TX			
NAPE — North American Prospect Expo (AAPL) — Summer	17–19 August Houston, TX				
OTC – Offshore Technology Conference (SPE)	2–5 May Houston, TX	30 April–3 May Houston, TX	6–9 May Houston, TX	5–8 May Houston, TX	
PETEX (PESGB)	Not Held				
Society of Exploration Geophysicists (SEG)	18–23 September San Antonio, TX	4–9 November Las Vegas, NV	22–27 September Houston, TX	26–31 October Denver, CO	
Society of Independent Earth Scientists (SIPES)	20–23 June Jackson Hole, WY				
Society of Petroleum Engineers (SPE)	30 Oct-2 Nov Denver, CO	8–10 October San Antonio, TX	30 Sept-2 Oct New Orleans, LA		
Society of Professional Well Log Analysts (SPWLA)	14–18 May Colorado Springs, CO				

## 2012 SPRING FLING SPONSORS THANKS FOR YOUR SUPPORT

#### **BRONZE**

Plains Marketing, LP Energy Drilling Company

Brunini, Grantham, Grower & Hewes, PLLC
Marlin Exploration, LLC
Energen Resources Corporation

**SILVER** 

Blair & Bondurant, PA

## **GOLD**

Spooner Energy, Inc.

Pruet Oil Company, LLC

Venture Oil & Gas, Inc.

CGGVeritas Land, Inc.

Tellus Operating Group. LLC

Weatherford Lads

Seismic Exchange

# **GEO LINK POST**

USGS TAPESTRY OF TIME AND TERRAIN <a href="http://tapestry.usgs.gov">http://tapestry.usgs.gov</a> The CCGS is donating to all of the 5th and 6th grade schools in the Coastal Bend. Check it out—it is a spectacular map. You might want a framed one for your own office. The one in my office has glass and a metal frame, and it cost \$400 and it does not look as good as the ones we are giving to the schools. Call Owen 510-6224 if you want one for your office for \$150. Duncan, Mike, Chris, Dave, Bob Randy, Seb., Kevin, Ken, Craig, Patrick, Robert.

FREE TEXAS TOPO'S <a href="http://www.tnris.state.tx.us/digital.htm">http://www.tnris.state.tx.us/digital.htm</a> these are TIFF files from your state government that can be downloaded and printed. You can add them to SMT by converting them first in Globalmapper. Other digital data as well.

FREE NATIONAL TOPO'S <a href="http://store.usgs.gov/b2c\_usgs/b2c/start/(xcm=r3standardpitrex\_prd)/.do">http://store.usgs.gov/b2c\_usgs/b2c/start/(xcm=r3standardpitrex\_prd)/.do</a> go to this webpage and look on the extreme right side to the box titled TOPO MAPS <a href="https://doi.org/10.2007/journal.new.gov/b2c\_usgs/b2c/start/(xcm=r3standardpitrex\_prd)/.do</a> go to this webpage and look on the extreme right side to the box titled TOPO MAPS <a href="https://doi.org/10.2007/journal.new.gov/b2c\_usgs/b2c/start/">DOWNLOAD</a> TOPO MAPS FREE.

http://www.geographynetwork.com/ Go here and try their top 5 map services. My favorite is 'USGS Elevation Date.' Zoom in on your favorite places and see great shaded relief images. One of my favorites is the Great Sand Dunes National Park in south central Colorado. Nice Dunes.

<u>http://antwrp.gsfc.nasa.gov/apod/astropix.html</u> Astronomy picture of the day — awesome. I click this page everyday.

http://www.spacimaging.com/gallery/ioweek/iow.htm Amazing satellite images. Check out the gallery.

http://www.ngdc.noaa.gov/seg/topo/globegal.shtml More great maps to share with kids and students.

www.geo.org Don't forget we have our own web page.

http://micro.magneet.fsu.edu/primer/java/scienceoptiscu/owersof10/

http://asterweb.jpl.nasa.gov/galery/default.htm Great satellite images of volcanoes

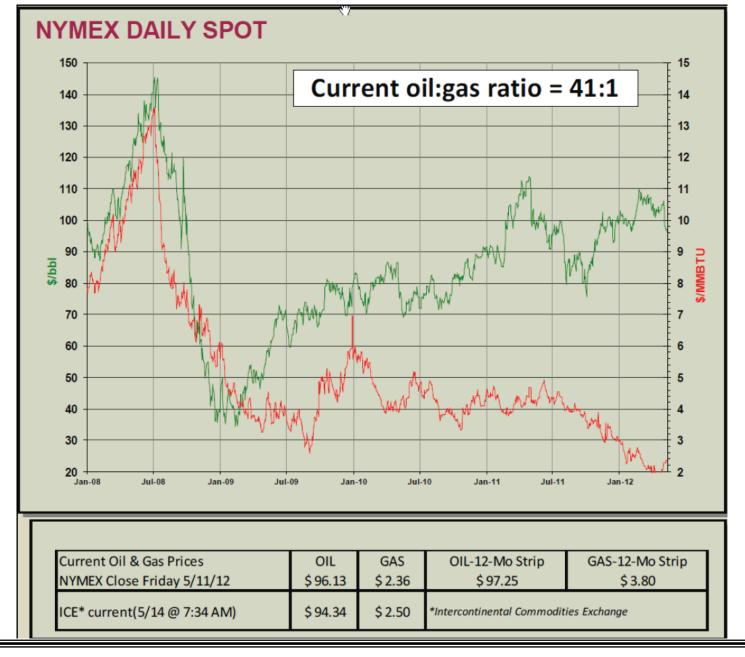
http://terra.nasa.gov/gallery/

www.ermapper.com They have a great free downloadable viewer for TIFF and other graphic files called ER Viewer.

www.drillinginfo.com This is an incredible (subscription) well and completion data service for independents. Can be demo'ed for free.

<u>http://terrasrver.com/</u> Go here to download free aerial photo images that can be plotted under your digital land and well data. Images down to 1 meter resolution, searchable by Lat Long coordinate. Useful for resolving well location questions.

http://www.fs.fed.us/gpnf/volcanocams/msh/ This is a live cam of Mt. St. Helens refreshed every 5 minutes. At the bottom are old videos of past eruptions in this cycle. It is worth a watch especially now.



SOURCE: Oil & Gas Asset Clearinghouse

## TURN IT TO THE RIGHT!



# Do you have any articles that you want to share with the MGS membership?

Something you read online or something you wrote.

Please email them to the MGS Editor at mgs@treetop.us.com.

We would like to add more content from the membership.

## **Attention MGS Members:**

June 2012 will be the last month the MGS Bulletin will printed and mailed out. From that point on the only version will be in digital .PDF file format.



#### MGS BOLAND SCHOLARSHIP FUND

The Society's L. F. Boland Scholarship Fund is open to donations (tax deductible) year round. Your contribution will help the Society recognize and reward outstanding earth science students at its annual Honors Day meeting on April 12th, 2012.

Since inception in 1982, the Society has honored 112 students with the Boland Award. If you would like to contribute, please contact Dave Cate at 601-718-9397 or mail your check (L. F. Boland Scholarship Fund) to him at 217 W. Capitol St., Jackson, MS 39201.

The MGS gratefully acknowledges the following contributors to the L. F. Boland Scholarship Fund for the 2011-2012 year.

Maurice Birdwell Maurice Meylan Julius Ridgway

Kieth Gourges
Philip Reeves
Dave Cate

Tony Stuart Terry Bryant Glen Clark

Chris Franks
Donnie Lambert

Joe Mcduff Jim Michael

The Boland Family

Ken McCarley

I. Meade Hufford

Vaughan Watkins Jak Douglas

#### In Memory of Stewart W. Welch:

Ralph Hines, Paul Day

James Stewart, Pruet Oil Company LLC

M/M Lindsay Stewart

Lawrence Favreau Family

Glenn Clark Family

John Purry – Greenfield Farms

Paul Lussier Co.

Elizabeth Upshaw

Jeff Katz

David Garrett - Sadara Project

Donnie Lambert

Frank Perkins

Stewart & Jane Welch- "In Memory of Fleming Browning, Dee Layman and

Jim Furrh"

Frank Perkins Family- "In Memory of

Marcial Forrester

## **MGS Honorary Members**

Esther Applin\*

**Verne Culbertson\*** 

David C. Harrell\*

**Dudley J. Hughes** 

Walter P. Jones\*

Winnie McGlammery\*

**Maurice E. Miesse\*** 

Marvin E. Norman\*

**Thurston Connell Rader\*** 

**Henry Toler\*** 

**Charles H. Williams** 

Paul Applin\*

**H. Leroy Francis\*** 

Oleta R. Harrell\*

**Urban B. Hughes\*** 

**Harold Karges\*** 

**Thomas McGlothin\*** 

**Emil Monsour\*** 

Marvin L. Oxley\*

**Baxter Smith\*** 

H. Vaughn Watkins

Jerry Zoble

**Lawrence F. Boland\*** 

Jim Furrh\*

**Ralph Hines** 

Wendell B. Johnson \*

Wilbur H. Knight\*

Frederic F. Mellen\*

William H. Moore\*

Richard R. Priddy\*

Harry V. Spooner

Stewart W. Welch

**Julius Ridgeway** 

<sup>\*</sup> deceased

#### MEMBERSHIP APPLICATION / RENEWAL FORM

## MISSISSIPPI GEOLOGICAL SOCIETY P.O. BOX 422, JACKSON, MISSISSIPPI 39205-0422

#### 2011-2012

Membership year is June through May

New Membership (\$20/yr)	Renewal (\$20/yr)	Student (FREE)	Associate (\$20/yr)
Boland Scholarship Fund	l Donation \$	Total Amount Enclo	sed \$
Last Name:	First:_		MI:
Mailing Address:			
Office Phone:	Home Phone:	FA	X:
E-mail Address:			
College/University Attended:			
Degree(s) Obtained and Year	(s) Awarded:		
Professional Associations, Ce	rtifications, & Licenses:		

## The following are MGS members in good standing

Ken Adams
Les Altman
Bill Bagnall (O)
Larry Baria
Neil Barnes (O)
Maurice Birdwell
Randy Bissell
Bruce Blake
Michael Bograd
Chris Bowen
Terry Bryant

Kyle Carlton
Dave Cate
Matt Caton (O)
Glenn Clark
Charles Coney
Steve Craft
Paul Day

Charles Doubek

Alvin Byrd

Jak Douglas
Dave Easom
Jo Everett
Jim Files (O)
J. Michael Fincher

Chris Franks
Stan Galicki
Bob Gaston
Erin Gilmore

Max Gilpin Keith Gourgues Carl Grey

Paul Gribas
Tom Giosa
Jeffrey Hall
David Hancock
Danny Harrelson
Andrew Head
James Harris

Franklin Heitmuller Dan Herlihy

Robert Herr
David Hilton
Todd Hines
Johnny Holifield
Ed Hollingsworth
Bernard Holman
I Meade Hufford

Lisa Ivshin
Kevin Jefferys
Ron Jinkins
Dustin Johnson
Lars Johnson

James (Jim) Johnson Joe Johnson (O) Fred Katzenmeyer Karl Kaufmann Barbara Kearney Stanley King (O) Donnie Lambert James Landrem S. Cody Lenert

James Libiez
Michael Lieser
Joe Lott
Ken Magee
R. P. Major
Ken McCarley
Joe McDuff
Phillip Meadows
Maurice Meylan
James Michael
David Miller

Dean Miller

Lew Murray

William (Billy) Mounger, II

Jack Moody
Pat Moore
Charlie Morrison
James Nix
James Norris
Frank Perkins
Thang Pham
Jeanne Phelps
Robert Phillips
William Potthoff
Billy Powell
Mike Rasmussen

Mike Rasmussen
Jim Rawls
Philip Reeves
Armondo Ricci
Bill Ridgway
Gail Russell
Winston Russell
Howard Samsel
Robert Schneeflock

Mark Scott

Thomas Bing Seitz George Self, Jr. C. David Senor Brendan Sidereas

**Brendan Sidereas Drew Sills** John Silvernail Kevin Skees Gary Slade Charles Smith George T. Smith Jim Sparks Michal Spooner James Starnes Jim Stevens Lindsey Stewart Edwin Stricker **Tony Stuart** John Sullivan Andy Sylte Tom Sylte Michael Taylor Stan Thieling David Thompson Sid Thompson Colby Thrash

Colby Thrash
Wayne Upchurch
Watts Ueltschey
George Vockroth
Steve Walker
Steve Walkinshaw
Fred Walsh
Johnnie Wanger
Mark Wyatt

Mark Wyatt
Rob Weyman
Joe White
Bradley Winton
Robert Womack, Jr
Stephen Richard Yancey

#### MGS ADVERTISING ORDER FORM

#### **September 2010 – May 2011**

#### I. Bulletin Advertisements:

Size	Rate/Year	Amt. Remitted
Full Page Ad (6" x 8")	\$500	\$
1/2 Page Ad (6" x 4")	\$300	\$
1/4 Page Ad (3" x 4")	\$200	\$
Business Card Ad (1 1/2" x 3")	\$100	\$
Professional Listing (1/2" x 3")	\$ 50	\$

#### II. Web Page Advertisements (www.missgeo.com):

Type of Web Page Ad	Rate/Year	Amt. Remitted
Front Page Sponsor		
(Banner Ad – limit of 5)	\$500	\$
Second Page Banner Ad	\$250	\$
Professional Listing/Link	\$100	\$

(Note: Please contact Steve Walkinshaw at (601) 607-3227 or mail@visionexploration.com for details concerning placing your ad on the MGS web site.)

Total Remitted \$

Please make checks payable to the Mississippi Geological Society. If you have any questions, contact Matt Caton at (601) 898-7444 or mcaton@tellusoperating.com

## SEI®

#### SEISMIC EXCHANGE, INC.

201 St. Charles Ave., Suite 4300 New Orleans, LA 70170-4300 (504) 581-7153 • Fax (504) 581-9591

HOWARD PATTON

#### PRUET OIL COMPANY, LLC

OIL & GAS EXPLORATION

217 WEST CAPITOL STREET JACKSON, MS 39201

OFFICE: (601) 948-5279 FAX: (601) 944-1281

#### W. LESTER AULTMAN

125 South Congress St., Suite 1212, Jackson, MS 39201 Office (601) 353-2738 Res. (601) 924-4830

#### VANTAGE OIL COMPANY

7170 Tank Road Terry, MS 39170 (601) 878-0593



P. O. Box 52768 (70505) 1000 E. St. Mary Blvd. Lafayette, La. 70503

Off. (337) 234-2326 Fax (337) 234-2330 Cell (337) 288-4089



#### WATTS C. UELTSCHEY

OFFICE (601) 960-6871 | FAX (601) 960-6902 E-MAIL WATTS@BRUNINLCOM | WWW.BRUNINLCOM

BRUNINI, GRANTHAM, GROWER & HEWES, PLLC ATTORNEYS AT LAW

190 EAST CAPITOL STREET SUITE 100 JACKSON, MS 39201 MAILING ADDRESS: P.O. DRAWER 119 JACKSON, MS 39205



### Day Dreams Resources, LLC Jerry P. Ogden

AND GAS EXPLORATION AND PRODUCTION CONSULTING PETROLEUM ENGINEER

Jerry P. Ogden, Pet. Eng.

P. O. Box 101 Natchez, MS 39121

email: ogdenjerryp@bellsouth.net

Office (601) 446-8105 Fax (601) 446-8844 Cell (601) 807-1000

EXPLORATION, L.L.C.



401 Edwards Street, Suite 1200 Shreveport, LA 71101

> P.O. Box 1367 Shreveport, LA 71164

office: (318) 222-8406 fax: (318) 222-6061 email: mei@marlinexploration.com



#### Jason Stockstill

Marketing Representative

#### DAWSON GEOPHYSICAL COMPANY

508 West Wall, Suite 800 Midland, Texas 79701-5010 Telephone 432/684-3000

Fax

432/684-3030 432/967-4099

Cell e-mail:

stockstill@dawson3d.com

Jon Q=Petersen President

Autie T. Orjias

V.P./Land Manager

Dean Giles Secretary/Treasurer

Joe R. White, Jr. Chief Geologist

S. Cody Lenert Geologist

Ryan Q=Petersen Land

**Rhonda White** Admin. Assistant



CONTRACT DRILLING 3000 – 15,000 FEET MS-AL-FL-ARK-LA-TEX

Pat Burns, Jr. P. O. Box 905

Jody Helbling 601-446-5259 413 Liberty Rd.

Nestor Navarro (Fax)601-446-8607 Natchez, MS 39121



#### **OPERATING GROUP, LLC**

602 Crescent Place, Suite 100 Ridgeland, MS 39157

601-898-7444 Voice 601-898-7446 Fax

BRIAN SIMS

EXPLOITATION GEOLOGIC MANAGER

Email: bsims@tellusoperating.com

#### OWLCO

Oil Well Logging Company P. O. Box 1692 Madison, MS 39130

(601) 477-8315



#### MICHAEL L. BLACKWELL H. DON NOBLITT

603 Northpark Drive • Ridgeland, MS 39157 (601) 957-3550

BLAIR & BONDURANT, P.A. ATTORNEYS AT LAW

WILLIAM F. BLAIR

Karl J. Kaufmann President

Suite B 546 Keyway Drive Jackson, MS 39232

601-936-3601 Fax 601-936-3646 coukauf@aol.com

## Telecopier: (601) 992-9189 Email:

P.O. Box 321423

Jackson, MS 39232

Telephone: (601) 992-4477

## ARK-LA-TEX

400 TRAVIS - SUITE 500 SHREVEPORT, LOUISIANA 71101-3113

G IBRARY, INC.

Marie Pace MANAGER

PHONE (318) 227-1641 FAX (318) 227-1642

1368 Old Fannin Road

Brandon, MS 39047

Suite 300



100 N. Van Buren Street Post Office Box 415 Carthage, MS 39051 (601) 298-0200 (601) 298-0201 Fax

E. Wayne Upchurch President

## BRUXOIL, INC.

DAVID K. BROOKS - PRESIDENT RAYMOND A. HELFRICH - VICE PRESIDENT DOROTHY M. JAUBERT

> P. O. Box 16929 Jackson, MS 39236 (601) 981-5722 FAX: (601) 366-9490



#### John G. Cox

Geologist

603 Northpark Drive, Suite 300 Ridgeland, Mississippi 39157

601.978.1763 fax 601.952.0425 john\_cox@bellsouth.net

### **MOON & HINES**

OIL & GAS EXPLORATION

#### MOON-HINES-TIGRETT OPERATING CO., INC. PROPERTY MANAGEMENT

PO BOX 3216 RIDGELAND, MS 39158

OFFICE (601) 572-8300

FAX (601) 572-8310



#### ROUNDTREE & ASSOCIATES, INC.

OIL AND GAS PRODUCTION 210 Trace Colony Park Drive, Ridgeland, MS 39157 Phone (601) 355-4530



## Exploration, Inc.

Lynn D. Boone President

J.C. Carlisle Vice President

21 Wire Road P.O. Box 8660 Huntsville, TX 77340

Phone: 936-295-4066 Fax: 936-295-4042 Email: jcc9551@aolcom



#### KELTON OPERATING COMPANY, INC. since 1953

605 SUN TRUST TOWER 220 W. GARDEN STREET PENSACOLA, FL 32501 P.O. BOX 230 PENSACOLA, FL 32591

TELEPHONE (850) 434-6830 FACSIMILE (850) 434-6842

#### I. Meade Hufford, CPL

Owner-President

#### **Energy Land Services**

Oil & Gas Exploration

99 N. Post Oak Lane

Suite 6101

Houston, TX 77024 Phone: 713-888-0012 Cell: 713-705-7235

E-mail: hufford1913@aol.com VA Phone: 804-438-5852

#### SPOONER PETROLEUM COMPANY

210 East Capitol St., Suite 956 Jackson, Mississippi 39201

Oil & Gas Production & Exploration
Contract Operations

601-969-1831

#### E. GEOFFREY JEFFREYS

Petroleum Consultant

OIL., CAS AND MINERAL APPRAISALS

115 Fairway Drive Daphne, AL 36526 egjeffreys@aol.com Off (251) 621-1850 Fx (251) 621-1630 Cell (251) 709-7919



President & COO

John Richardson

Senior Vice President
Operations
Paul Sparks

General Manager
Acquisitions & Engineering
Gene Cash

General Manager
Geology
Ron Tisdale

General Manager Land Paul Rote (205)326-2721

#### JULIUS M. RIDGWAY

COASTAL EXPLORATION, INC.

1437 OLD SQUARE ROAD, #104 JACKSON, MISSISSIPPI 39211

601-362-0502 FAX: 601-362-5397

#### JAMES B. FURRH, Jr., Inc.

Oil & Gas Exploration

4450 Old Canton Road, Suite 205, Jackson, MS 39211 Phone (601) 982-9393 Fax (601) 982-9785

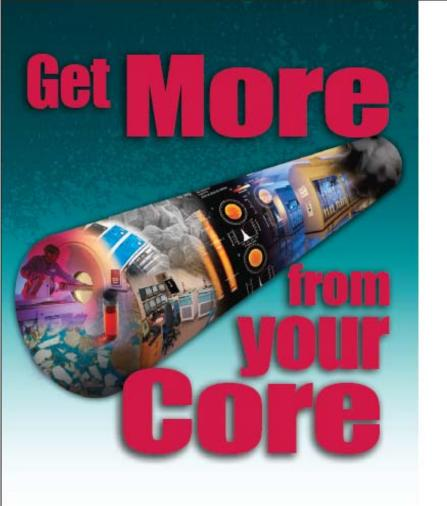
Bryant Miller 1837 Peachtree Street Jackson, MS 39202 bryantgmiller@bryantgmiller.com

Joseph H. McDuff Geologist



351 Chapel Loop Mandeville, LA 70471 985.845.9430 jhmcduff@charter.net





With reservoirs becoming increasingly complex, you need the most accurate information you can get to better understand your reservoir.

Weatherford Labs helps you get more from your core by combining an unsurpassed global team of geoscientists, engineers, technicians and researchers with the industry's most comprehensive, integrated laboratory services worldwide. From core analysis, sorption, geochemistry and isotopic composition to detailed basin modeling and comprehensive data packages, we provide you with real reservoir rock and fluid information that hasn't been distilled by a simulator or iterated by software.

We call it "The Ground Truth" – giving you the accurate answers you need for better reservoir understanding. You'll call it a better return on your reservoir investment. To learn more, contact TheGroundTruth@weatherfordlabs.com.



© 2011 Weetherford, All rights reserved. Incorporates proprietary and patented Weetherford technology



## **MISSISSIPPI GEOLOGICAL SOCIETY**

## **PAST PRESIDENTS**

1939-1940	Henry N. Toler	1973-1974	Larry Walter
1940-1941	Urban B. Hughes	1974-1975	W. E. "Gene" Taylor
1941-1942	J. Tom McGlothlin	1975-1976	Jerry E. Zoble
1942-1943	Dave C. Harrell	1976-1977	P. David Cate
1943-1944	K. K. "Bob" Spooner	1977-1978	Sarah Childress
1944-1945	L. R. McFarland	1978-1979	Les Aultman
1945-1946	J. B. Story	1979-1980	Philip R. Reeves
1946-1947	Frederic F. Mellen	1980-1981	Marshall Kern
1947-1948	H. Lee Spyres	1981-1982	Stephen Oivanki
	Robert D. Sprague	1982- 1983	James W. "Buddy" Twiner
1948-1949	Robert D. Sprague	1983- 1984	Charles H. Williams
1949-1950	E. T. ""Mike" Monsour	1984- 1985	C. Kip Ferns
1950-1951	J. Tate Clark	1985-1986	Steven S. Walkinshaw
	Charles E. Buck	1986-1987	J. R. ""Bob" White
1951-1952	George W. Field	1987-1988	Harry Spooner
1952-1953	James L. Md11in, Jr.	1988-1989	Stanley King
1953-1954	Wilbur H. Knight	1989-1990	Stan Galicki
1954-1955	A. Ed Blanton	1990-1991	E. James Files, Jr.
1955-1956	Gilbert A. Talley	1991-1992	Stephen L. Ingram, Sr.
1956-1957	Ben Ploch	1992-1993	Michael Noone/Stanley King
1957-1958	Emil Monsour	1993-1994	Brian Sims
1958-1959	Charles Brown	1994-1995	C. W. "Neil" Barnes
1959-1960	M. F. Kirby	1995-1996	Lester Aultman
1960-1961	Rudy Ewing	1996-1997	Jack S. Moody
1961-1962	Xavier M. Franscogna	1997-1998	George B. Vockroth
1962-1963	Robert B. Ross	1998-1999	Rick L. Ericksen
1963-1964	William A. Skees	1999-2000	Stanley King
	Marvin Oxley	2000-2001	John C. Marble
1964-1965	James F. Bollman	2001-2002	Andrew T. Sylte
1965-1966	Sankey L. Blanton	2002-2003	Aaron Lasker
1966-1967	Alan Jackson	2003-2004	John G. Cox
1967-1968	Julius M. Ridgway	2004-2005	James E. Starnes
1968-1969	Edward D. Minihan	2005-2006	Todd Hines
1969-1970	Kevin E. Cahill	2006-2007	Bob Schneeflock
1970-1971	John Lancaster	2007-2008	Tony Stuart
1971-1972	Larry Boland	2008-2009	Lisa Ivshin
1972-1973	Charles Barton	2009-2010	Joe Johnson
		2010-2011	Brian Sims